

- Install stabilized construction exit. Clear and grub.
- 4. Rough grading.
- . Install utilities. Construct roadways.
- Complete grading and install permanent seeding.
- 8. When all construction activity is completed and the site is stabilized, remove silt fence and re—seed any areas disturbed during construction and assure a healthy ground cover.

<u>Areas of Disturbance</u> During the construction of pavement, drainage, and utility improvements the entire lot will be disturbed.

Temporary stabiliztion \sim areas where construction activity temporarily ceases for at least 21 days will be stabilized with temporary seed no later than 14 days from the last construction activity in that area. All proposed fill material will be seeded.

under construction will have silt fencing or hay bales placed around the perimeter of the inlet all constructed inlets will have sandbags placed in front of the throat to collect sediment but allow flow of

Silt fence and/or hay bales will be installed at all outfalls, areas where water runs off th site; inlets

Storm Water Management Storm water drainage will be controlled by existing grass—lined drainage ditches. All areas affected by construction will be fine graded and have permanent seeding. The remainder of the area will remain in

Offsite Vehicle Tracking

A stabilized construction exit(s) will be established as shown on the plan to help reduce vehicle tracking of sediments. The paved street adjacent to the site exit will be swept to remove any excess mud, dirt, or rock tracked from the site. Dump trucks hauling material from the construction site will be covered with a tarpulin.

Certification of Compliance with State and Local Regulations

This stormwater pollution prevention plan reflects the city's/state's requirements for storm water management, erosion, and sediment control. To ensure compliance, this plan was prepared in accordance with the city's drainage policy.

Water Pollution Prevention Plan in accordance with the Bryan/College Station Unified Stormwater Design Guidelines and EPA requirements for storm water discharges associated with construction activity under General Permit, USACE 33 CFR, & Section 404 of the Clean Water Act, & Texas Pollutant Discharge Elimination System (TPDES) General Permit No. TXR150000 as administered by

the Texas Commission on Environmental Quality (TCEQ). 2. The Contractor shall not allow sediment to leave the work area or enter any adjoining channels. Additional measures to those shown on this plan and described in these notes may be required to prevent sediment from leaving the work area. The contractor shall be responsible for clean—up and restoration to original condition, including establishment or re-vegetation of any lands or channels affected should construction sediment be found outside of limits of

3. All disturbed areas are to have establishment of grass as outlined below. Contractor is responsible for watering, maintenance and establishment of grass for a period of 90 days beyond project acceptance. Contractor to guarantee all planted material growth and coverage for a period of 6 months. Growth and coverage shall be defined as 100% of the planted area with uniform coverage of grass greater than 1" in height with no bare spots greater than 2 square feet. A Second application of fibermulch is required for bare spots not meeting coverage requirement within 60 days of initial application. Areas adjacent to the building and within the development to receive block sodding

and/or landscaping are not included in this requirement. 4. Contractor is to maintain erosion control throughout duration of the project such that all work areas are to plan grades once vegetation is established. Insure sediment is not transported downstream from project via hay bales or silt fence installation. If erosion is observed in the field, additional erosion controls shall be installed.

5. Silt fencing is to be installed per detail. In lieu of silt fencing, contractor may use straw bale barriers or continuous extruded fabric berm filled with 3/4" gravel upon approval of the engineer. Sediment to be cleaned from silt fencing or other sediment control devices when depth of sediment reaches $\pm 1/3$ total height of device. Contractor is to insure erosion control devices are consistently installed and properly maintained.

NOI & NOT INFORMATION:

The site is approximately 1.2 acres and is located along Broadmoor Drive just northeast of the Briarcrest Drive intersection in Bryan, Texas. The site is located at North Latitude 30°36'54" and West Longitude 96°24'10". The site activity will consist of the construction of buildings and parking for a new commercial building. The only source of pollution is the erosion of exposed soil. Storm water from the site flow into Trib 4 of Burton Creek. The Contractor is responsible for containing all sediment on-site by utilizing siltation control devices, washdown areas, or seeding and sodding applications. It is the responsibility of the Contractor to utilize whatever techniques that are necessary to prevent erosion from this construction.

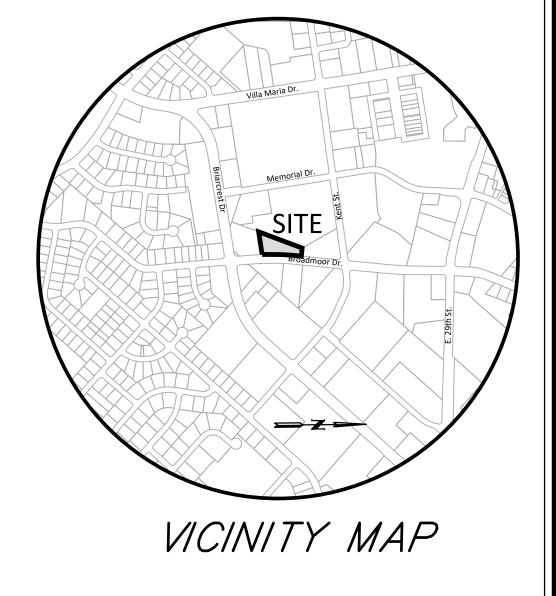
#4 Bars @ 18" O.C.E.W CONCRETE (4,000 psi) (See note below for thickness.) STABILIZED SUBGRADE MATERIAL AND PERCENTAGE TO BE DETERMINED BY GEOTECH LAB DURING Note: Concrete thickness shall be as follows: A. Main Drives = 7"

B. Parking Spaces = 5" Sidewalk = 4"

optimum moisture content.

D. Pavement sections shall be constructed in accordance with the BCS United Technical E. Subgrade shall be compacted to 95% of Standard Proctor Density as per ASTM D968 at moisture contents in the range of the optimum moisture content to 4% above the

PAVEMENT SECTION



GENERAL CONSTRUCTION NOTES:

It shall be the responsibility of the Contractor to verify the exact location of all existing underground utilities. Furthermore, the Contractor shall contact all utility company representatives a minimum of 48 hours in advance of any excavation.

B. Contact City of Bryan Water Services @ 979—209—5900 to locate public water and sewer lines. C. Contact TxDOT @ 979—778—2165

Construction within Public Right—of—Ways and easements must equal or exceed the BCS Unified Technical Specification and Standard Construction Details. All inspections shall be coordinated with the staff of the City Engineer of Bryan. In lieu of using the construction materials indicated in these plans, the Contractor shall obtain written approval from the Engineer for any

Trench Safety Requirements shall be in accordance with O.S.H.A. Standard 29 CFR Part 1926 Subpart P.

TRENCHING AND BACKFILLING: The backfilling of all trenches within structural areas shall be accomplished with cement stabilized sand placed to within 6" of paving sub-grade. The backfilling of all trenches outside of structural areas shall be placed so as to achieve 85 percent Modified Proctor Density. All backfilling shall be between optimum and 4 percent (4%) above optimum moisture content. Testing shall be provided by a certified laboratory at the Owner's expense to verify these standards. Any retesting due to substandard work shall be at the expense of the Contractor. Structural areas shall include all sidewalks and paved areas. For

streets, alleys and parking areas, the limits of the structural areas shall extend 5' beyond the curb lines or other paved areas. . It is the responsibility of the contractor to comply with all State and Federal Regulations regarding construction activities near energized overhead power lines. Additionally, the contractor shall coordinate all proposed work and procedures with the Bryan Texas Utilities (BTU)

Where a contradiction between plans and specifications occur, the plans shall be ruled as superior. Trenches may be left open overnight if properly barricaded to prevent pedestrian access. 9. It shall be the responsibility of the Contractor to prepare and maintain a SWPPP and submit a Small Construction Site Notice and coordinate with

City staff. Disturbed Area ~2.6 acres. 10. Contractor shall adjust all existing manholes and valve boxes to final grades. There will be no separate pay item will be this work.

11. Refer to Architectural Plans for top of finished light pole foundation elevations. 12. Construction of the fire line will need to comply with current NFPA 24 standards.

SITE PLAN NOTES:

1. This property is zoned C-1 Office
2. Owner & Applicant: Tx Construction and Investments, LLC

Proposed Use: Office The total site area as recorded in deed records is 1.15 acres

BUILDING USAGE DETAILS: PARKING ANALYSIS:

Total Required Parking Spaces: 17 spaces (1:200 Medical Office)

17 spaces Parking Spaces Provided: Handicap Spaces Required: 1 spaces

WATER AND SANITARY SEWER DEMANDS:

Average Daily Use = 4 GPM Peak Hourly Flow: = 12 GPM Wastewater Flow (Rate of Return = 75%): Pk = 9 GPM Avg. = 2.25 GPM (3,240 GPD)

FIRE FLOW REQUIREMENTS Required Fire Flow - 1,500 GPM for 3 HRS

- Note Isolation gate valve to be used for the fire line shall be AmPro with a LL562 lockable lid.

 <u>BASIS OF BEARINGS:</u> The bearing system and actual measure distance to the monuments are Grid North, Texas State Plane Coordinate System, Central Zone, NAD83 per GPS Observation.

1 spaces

- 10. According to the Flood Insurance Rate Maps for Brazos County, Texas and Incorporated Areas, Map Number 48041C0215F, Map Revised April 2, 2014, no portion of this property is located in a Special Flood Hazard Area. A LOMR to extend the flood plain will be submitted.
- 11. See Site Civil drawings for additional grading, layout information, Utility layout and Stormwater Pollution Prevention Plan.

 12. Building Setbacks shall comply with the City of Bryan Standards

Front Setback = 25' Side Setback = 5'

⊗ - 1/2" Iron Rod Found

E.A.E.

P.R.A.

Pr.A.E.

R.O.W. Right-of-Way

—85 — — Existing Sewer Line w/ size

—8w— — Existing Water Line w/ size

—6G— — Existing Gas Line w/ size

← Guy Anchor

——OE——OE— Existing Overhead Electric Line

Abbreviations
D.E. Drainage Easement
D.D.F.E. Drainage Detention Facility Easement

Brazos County Deed Records

Emergency Access Easement

Public Access Easement Brazos County Plat Records

Public Utility Easement

Utility Easement Private Access Easement

F.D.C. Fire Department Connection

Storm Drain Private Landscape Easement

Fire Hydrant Brazos County Official Records

- Street Side Setback = 15'
- Rear Setback = 5' 13. Backflow preventors shall be installed on all firelines and located in the waterclosets of each building.
- 14. Irrigation system to be installed by others. Irrigation system must be protected by either a Pressure Vacuum Breaker, a Reduced Pressure Principle Back Flow Device, or a Double-Check Back Flow Device. 15. All Backflow devices must be installed and tested upon installation.
- 16. The City shall not be responsible for repairs to parking lot lights or retaining walls that are located in existing utility easements should
- maintenance/replacement of their associated utilities be deemed necessary.
- 17. Contractor shall provide one (1) week advance notice to City prior to connecting to existing waterlines and shall coordinate the water line connections with the Utility Dept. and City Inspector.
- 18. Signage will be permitted separately. 19. NOTE: Demolition/Construction Waste — Site is required to provide containment for waste prior to and during demolition/construction. Solid
- waste roll off boxes and/or metal dumpsters shall be supplied by City or City permitted contractor(s) only. 20. The contractor shall be responsible for the containment and proper disposal of all liquid and solid waste associated with this project. The
- contractor shall use all means necessary to prevent the occurrence of windblown litter from the project site.
- Residential style container to be utilized for solid waste. 22. All utilities shown on the site plan are to be privately owned and maintained.
- 23. Where electric facilities are installed, BTU has the right to install, operate, relocate, construct, reconstruct, add to, maintain, inspect, patrol, enlarge, repair, remove and replace said facilities upon, over, under, and across the property included in the PUE to access electric facilities.

SITE PLAN $\overline{O} - 1/2$ " Iron Rod Set

1712 Broadmoor Drive

1.15 Acres Lot 2, Cedar Creek Subdivision Phase II John Austin Survey A-2

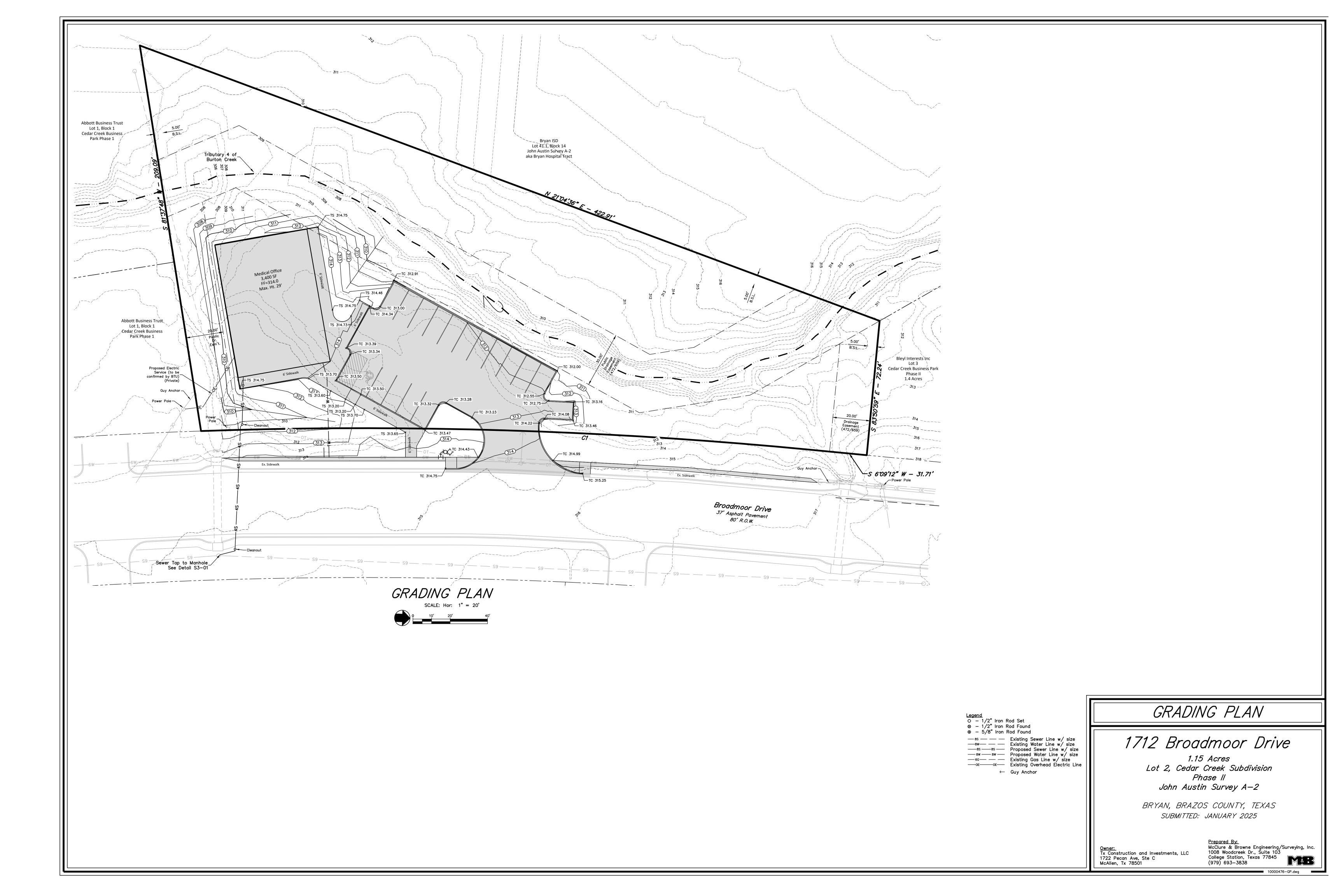
BRYAN, BRAZOS COUNTY, TEXAS SUBMITTED: JANUARY 2025

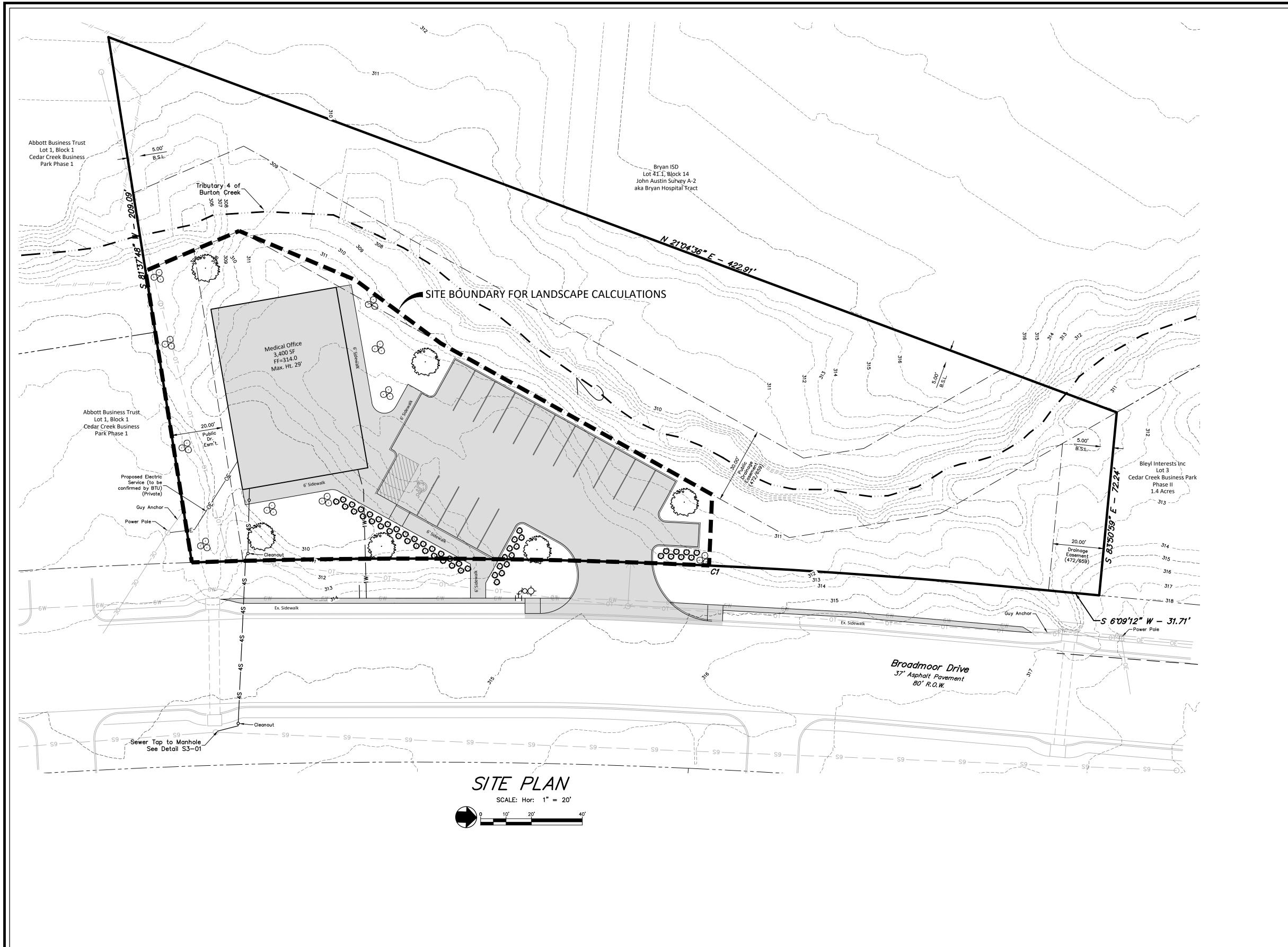
Owner:
Tx Construction and Investments, LLC

1722 Pecan Ave, Ste C McAllen, Tx 78501

McClure & Browne Engineering/Surveying, Inc. 1008 Woodcreek Dr., Suite 103 College Station, Texas 77845 (979) 693-3838

10000476-SP.dwg





LANDSCAPE NOTES

 AN IRRIGATION SYSTEM TO SERVICE ALL NEW PLANTING MUST BE APPROVED BY CITY AND INSTALLED BY A CERTIFICATE

OF DOCUMENTAL PRIOR TO ISSUE OF CERTIFICATE OF OCCUPANCY. 2. REPLACEMENT OF DEAD LANDSCAPING SHALL OCCUR WITHIN 90 DAYS OF NOTIFICATION. REPLACEMENT MATERIAL MUST BE OF SIMILAR CHARACTER AS THE DEAD LANDSCAPING. FAILURE TO REPLACE DEAD LANDSCAPING, AS REQUIRED BY THE OFFICIAL ZONING OFFICIAL OR HIS OR HER DESIGNEE, SHALL CONSTITUTE A VIOLATION OF THIS ARTICLE SUBJECT TO GENERAL PENALTY PROVISIONS OF CITY CODE SECTION 1-14. 3. TO ENSURE THE GROWTH OF TREES IN END ISLANDS, A MINIMUM OF 24" SOIL DEPTH AND 250 CUBIC FEET OF APPROPRIATE PLANTING MEDIUM IS REQUIRED PER TREE, WITH TOPSOIL MOUNDED TO A CENTER HEIGHT.

PROPOSED PLANT SPECIES

COMMON NAME BOTANICAL NAME
Canopy Trees to be used: Ulmus crassifolia
Cedar Elm

Non-Canopy Trees to be used: Lagerstroemia Indica Ground Cover to be used: Cynodon dactylon Bermuda Turf Grass

Proposed shrubs to be used: Rapheolepis indica Indian Hawthorn

LANDSCAPE REQUIREMENTS

	QTY.	POINT VALUE	COMMON NAME	SIZE	POINTS
See	6	250	Canopy Trees	>3"	1,500
000	10	100	Non—Canopy Trees (3 shown)	1.5" - 3"	1,000
0	49	10	Shrubs	2 gal.	490
TOTAL POINTS PROPOS				PROPOSED:	2,990
SITE ARE	A: 18,125 eloped Ar		POINTS R	EQ'D: 18,125*0.15	= 2,718

Legend O - 1/2" Iron Rod Set ⊗ - 1/2" Iron Rod Found ⊚ - 5/8" Iron Rod Found -8S - Existing Sewer Line w/ size
-8W - Existing Water Line w/ size
-8S - 8S - Proposed Sewer Line w/ size
-8W - 8W - Proposed Water Line w/ size
-6G - Existing Gas Line w/ size
-0E - Existing Overhead Electric Line

← Guy Anchor

LANDSCAPE PLAN

1712 Broadmoor Drive

1.15 Acres Lot 2, Cedar Creek Subdivision Phase II John Austin Survey A-2

BRYAN, BRAZOS COUNTY, TEXAS SUBMITTED: JANUARY 2025

Owner: Tx Construction and Investments, LLC 1722 Pecan Ave, Ste C McAllen, Tx 78501

(Developed Area)

Prepared By:

McClure & Browne Engineering/Surveying, Inc.
1008 Woodcreek Dr., Suite 103
College Station, Texas 77845
(979) 693-3838